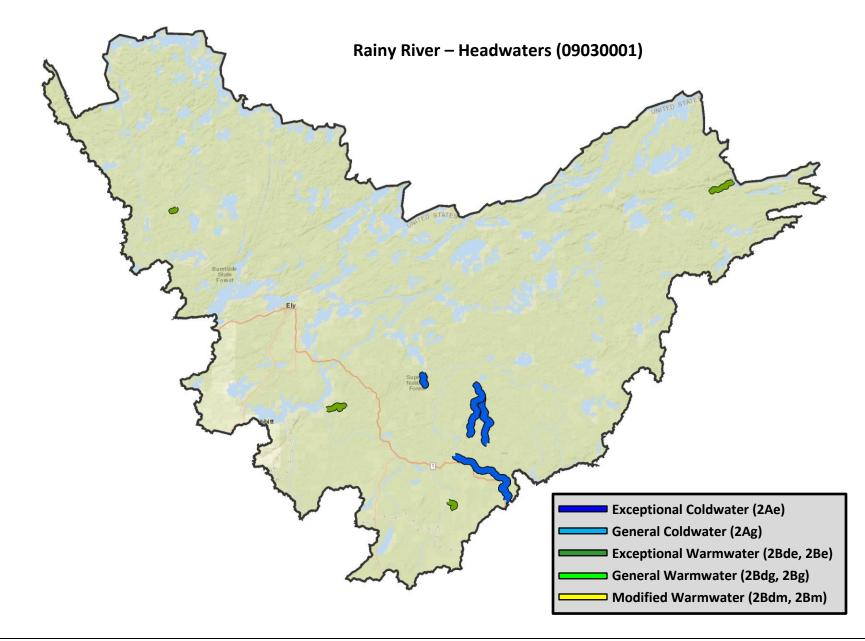
Appendix B: Maps of designated use changes -Lake of the Woods Basins

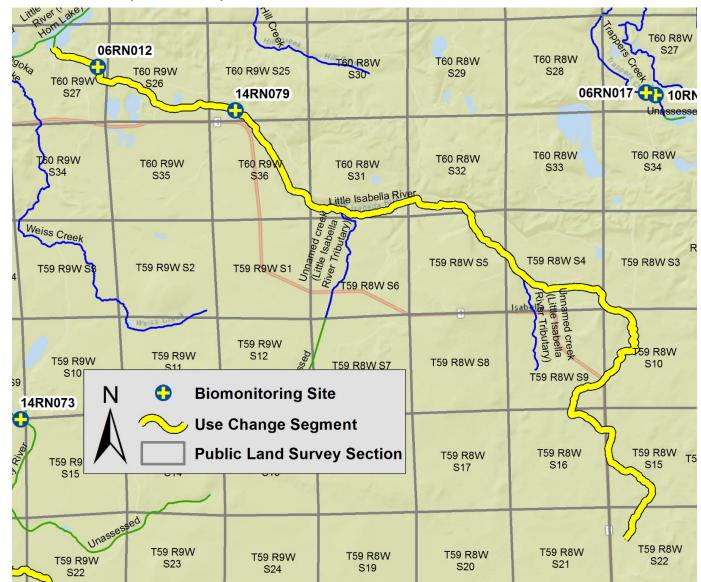
Watersheds

- 1. Rainy River Headwaters (09030001)
- 2. Little Fork River Watershed (09030005)

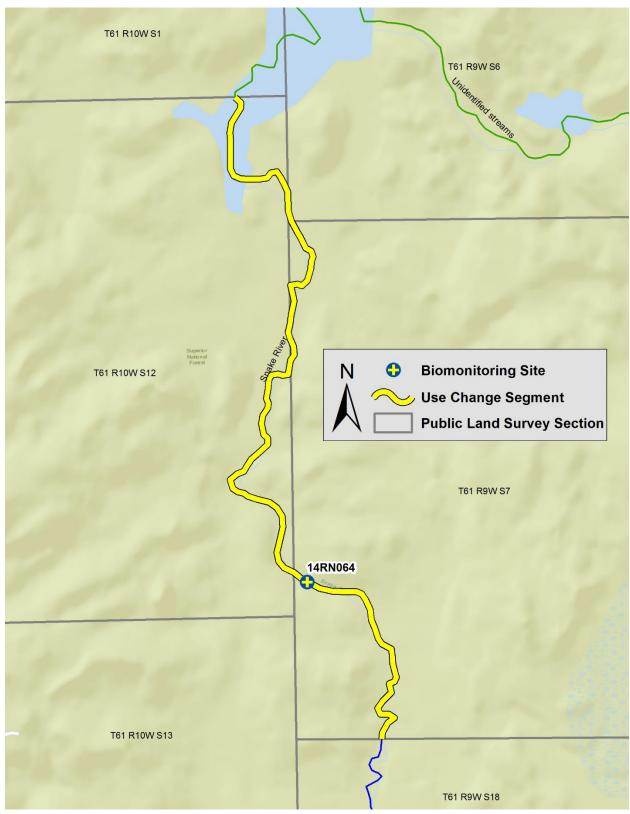
wq-rule4-21a2



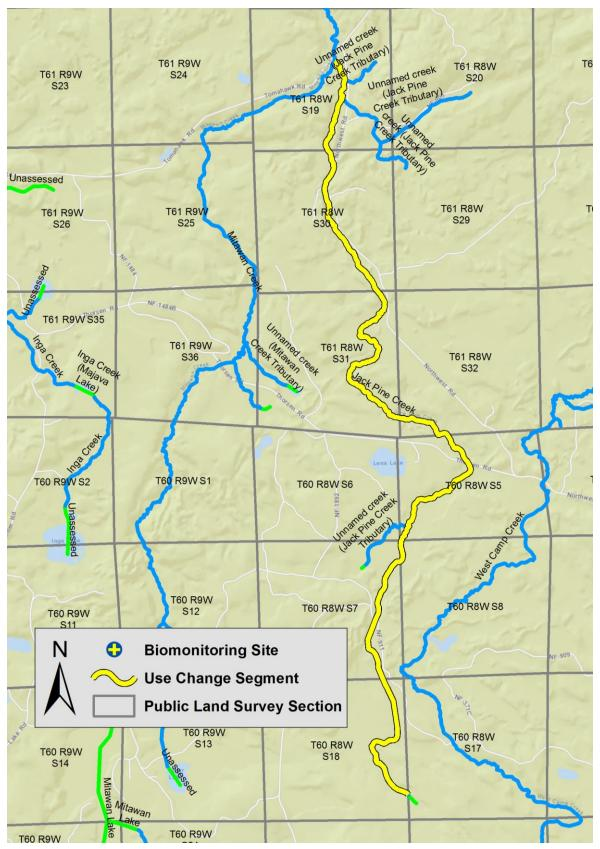
Little Isabella River (09030001-530)



Snake River (09030001-542)



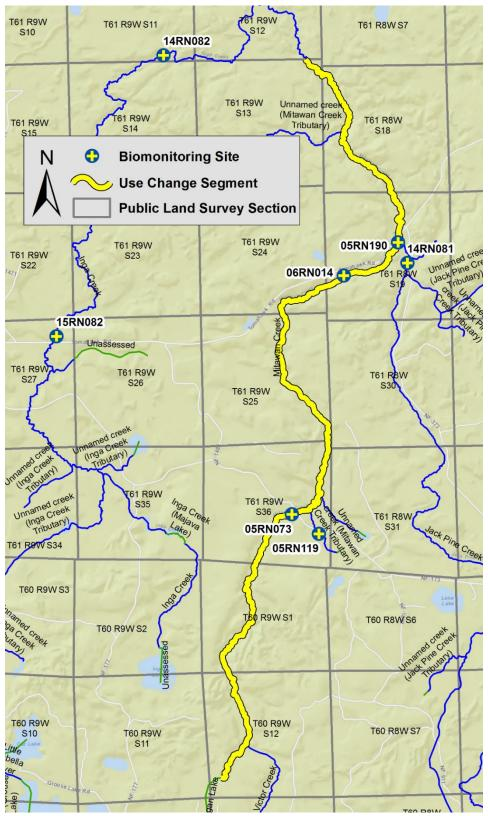
Jack Pine Creek (09030001-564)



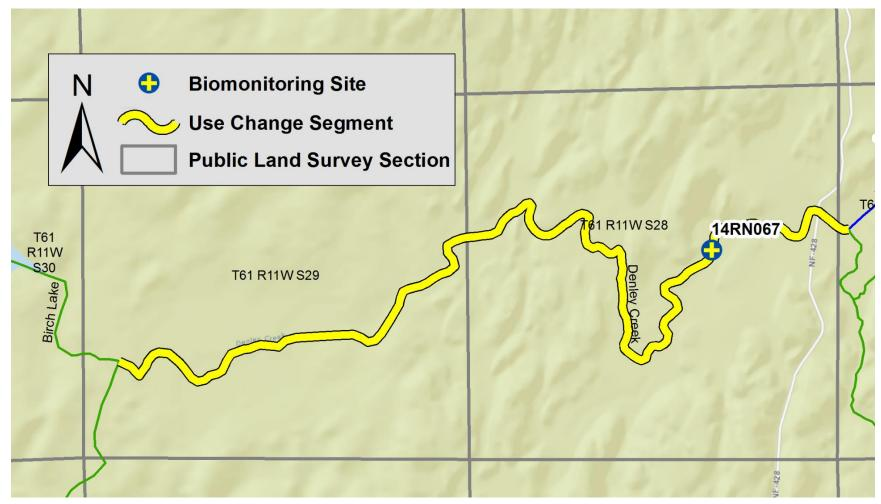
Maps of Designated Use Changes • June 2019

Minnesota Pollution Control Agency

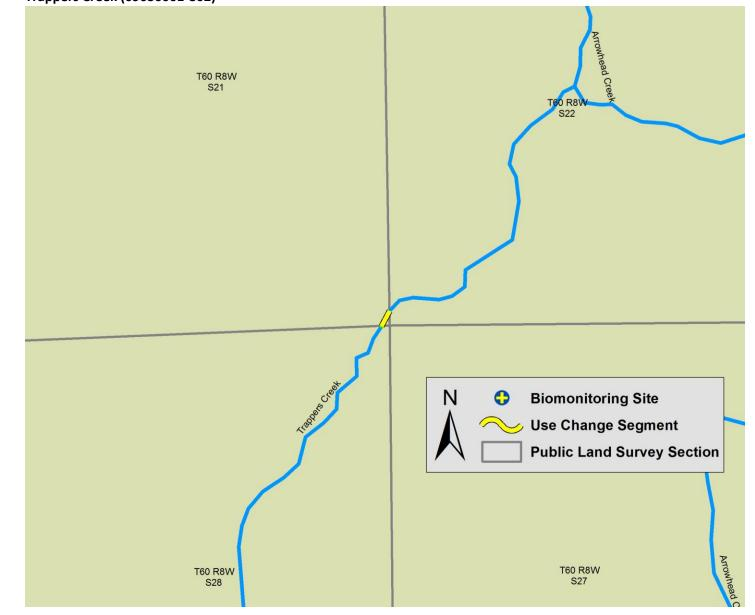
Mitawan Creek (09030001-568)



Denley Creek (09030001-627)



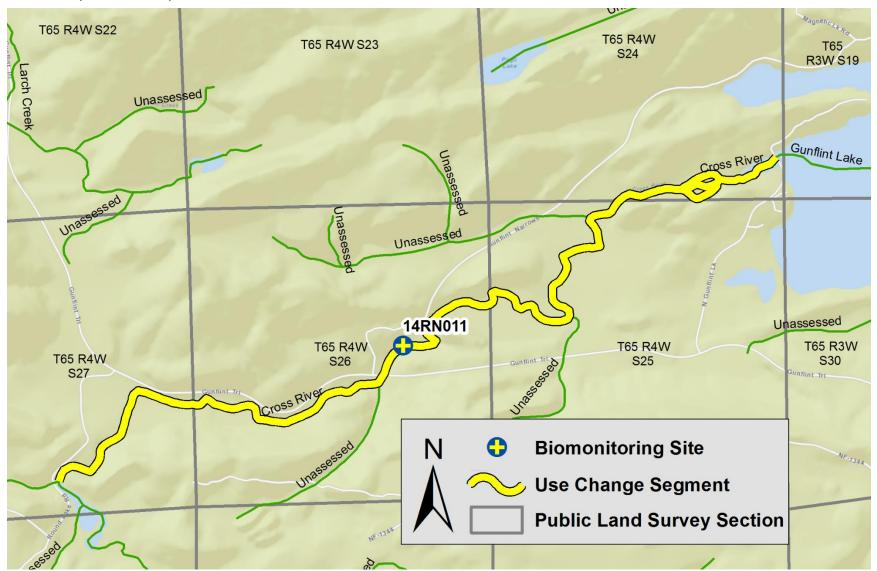
Trappers Creek (09030001-802)



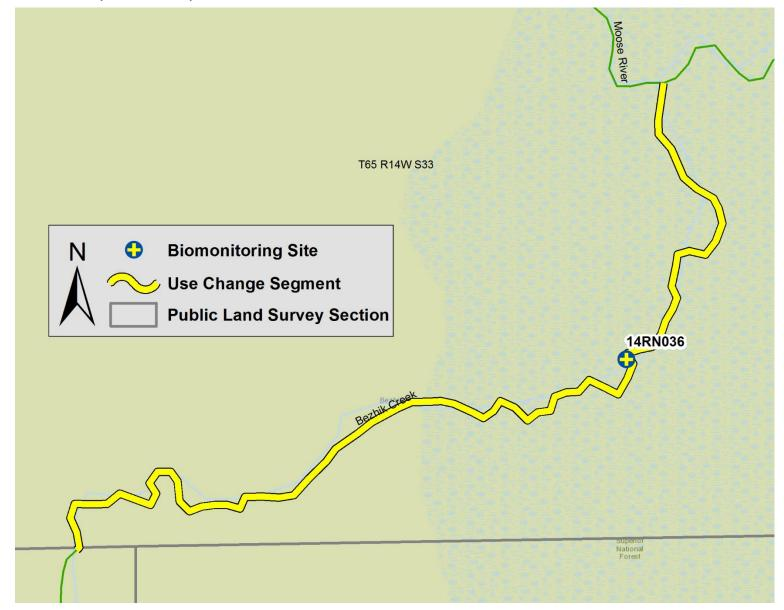
Maps of Designated Use Changes • June 2019

Minnesota Pollution Control Agency

Cross River (09030001-966)

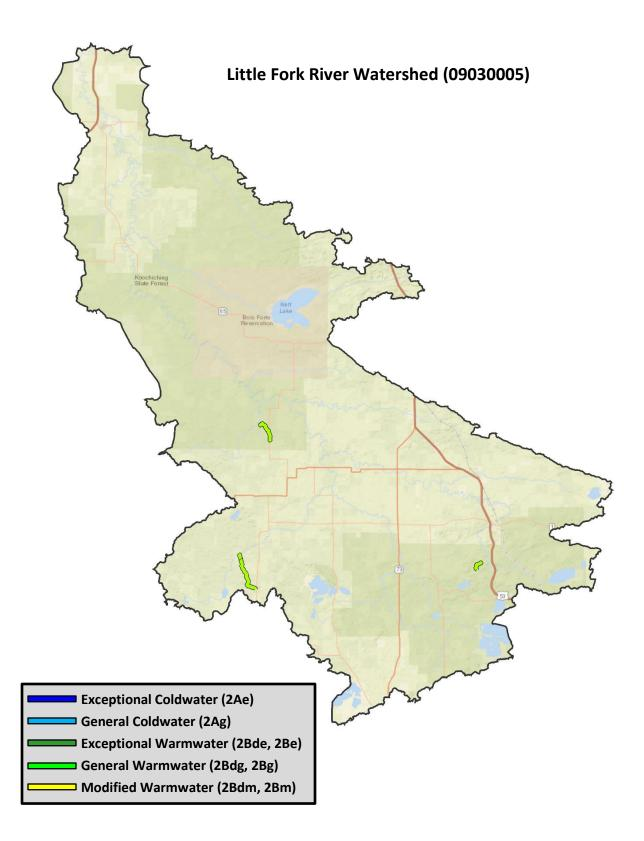


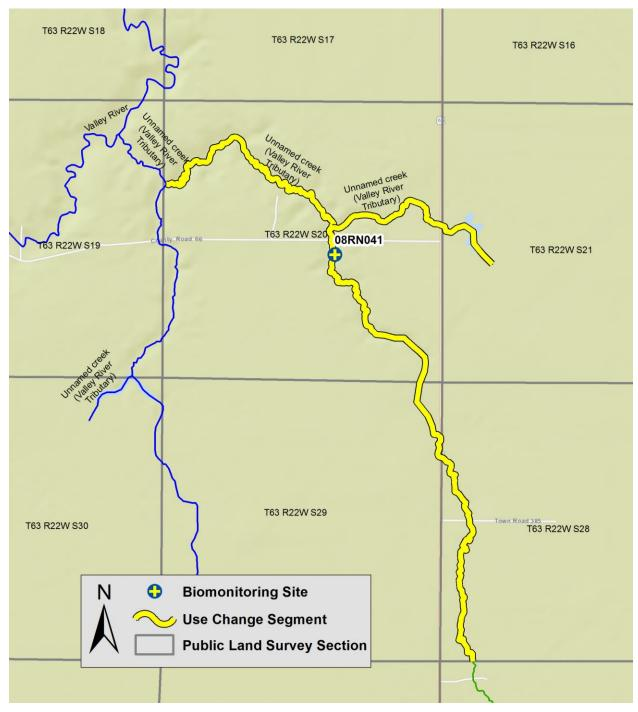
Bezhik Creek (09030001-975)



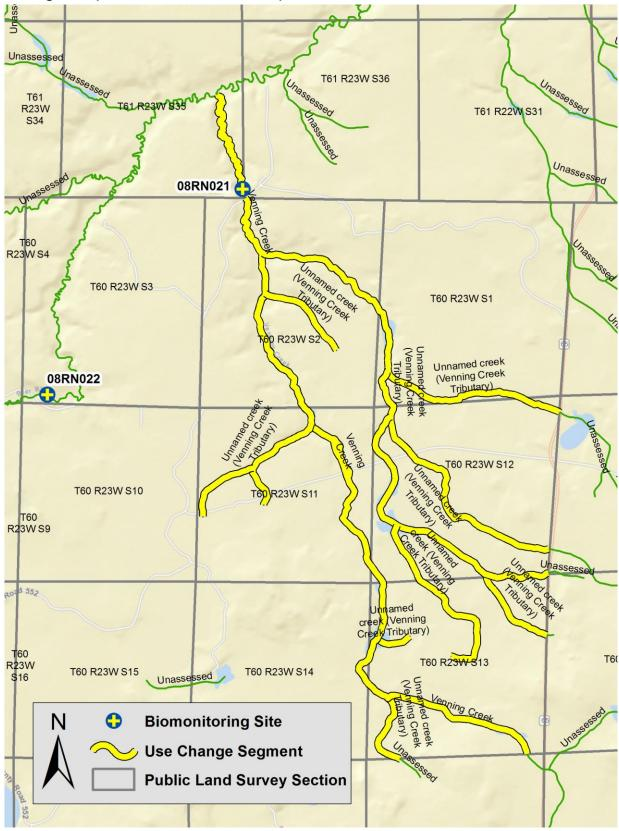
Maps of Designated Use Changes • June 2019

Minnesota Pollution Control Agency





Unnamed creek (Valley River Tributary) (09030005-562)



Venning Creek (09030005-568, 09030005-570)

